Insight for Smart Cooperation in GGIM

- Global cooperation in perspective of Korea GIS -

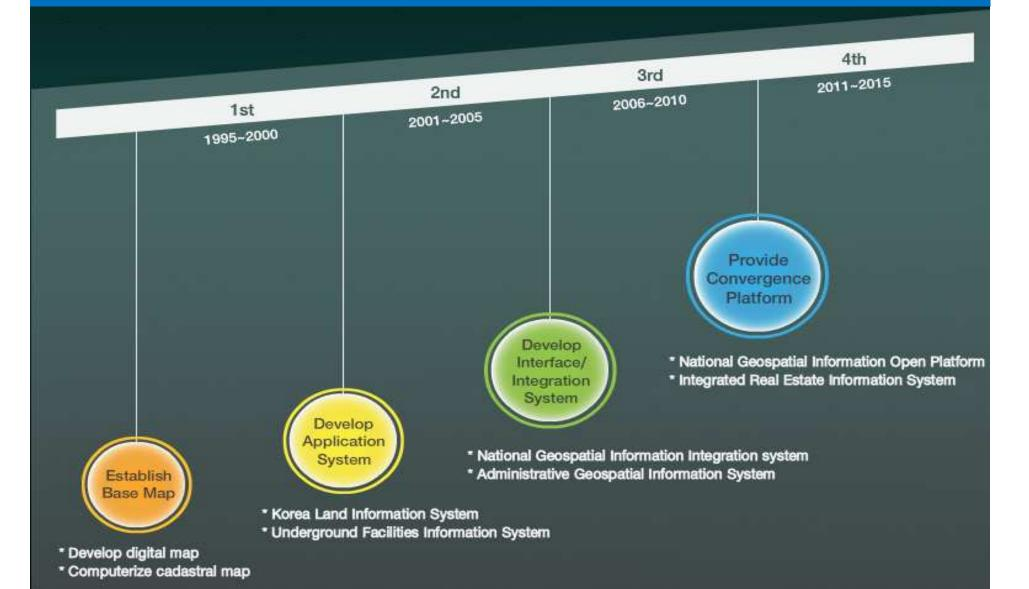


CONTENTS

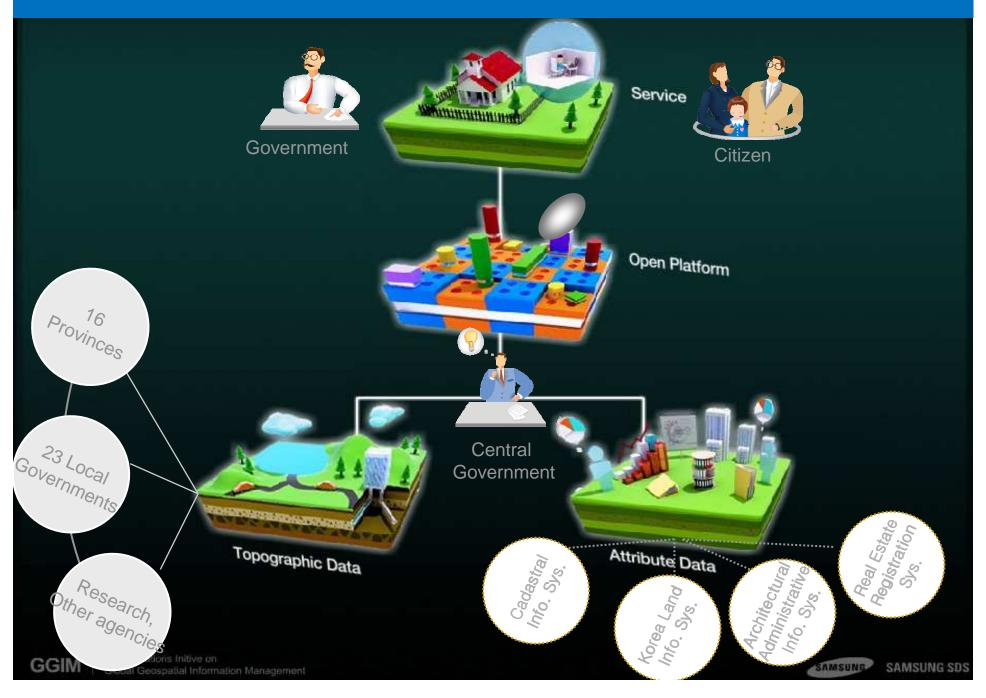
Korea GIS Korea GIS Master Plan 01 02 **Korea GIS Model Main System** 03 **National Spatial Data Infrastructure Estate Information Unification** 04 05 **Spatial Information Open Platform Service Case** 06 Flood disaster response 07 Heavy snowfall response 08 **Korea Land Information Service**

Cooperation

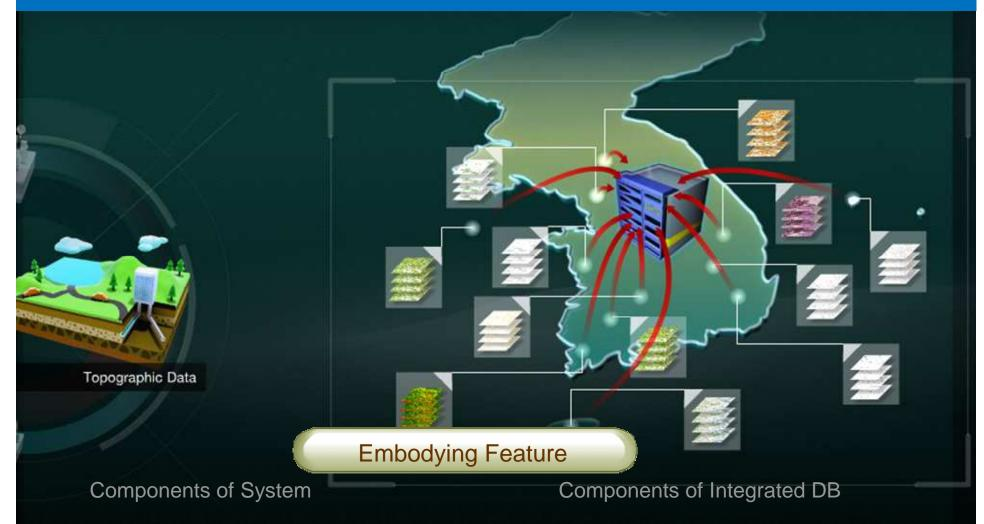
- 09 Direction of global cooperation
- 10 Challenges of global collaboration
- 11 Role for global cooperation



Korea GIS Model



National Spatial Data Infrastructure



- Data Channel Manager
- Information Service Framework
- Information Utilization System
- Policy Support System

- Basic Map/Other Geospatial Information
- Consecutive Cadastral Map
- Zoning Map etc.

Real Estate Information Unification

Unification of real estate information seeks convenience for the public services through integrating distributed ones

Current: 18 types of public documents

Cadastral Info. System

Land Info. Map Info.

토지(임야)대장 대지권등록부

경계점좌표 등록부 공유지연명부







Target: Comprehensive 1 public document

"Real Estate comprehensive registration system"



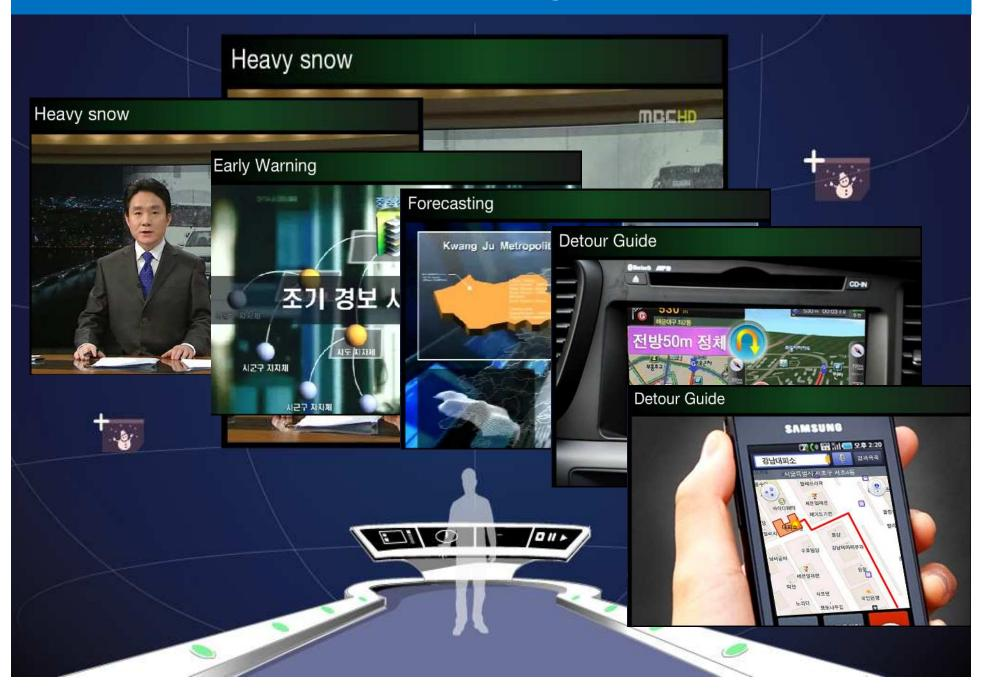
Spatial Information Open Platform



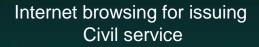
Geospatial Information Based Flood disaster response



Geospatial Information Based heavy snowfall response



Korea Land Information Service





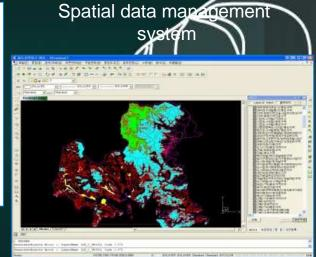


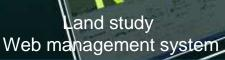


Internet civil service

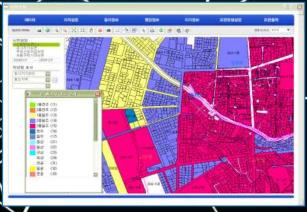


Land administrative system









Land information search system

The direction of global cooperation

 Share the goals with each nation's government and company

Commitment

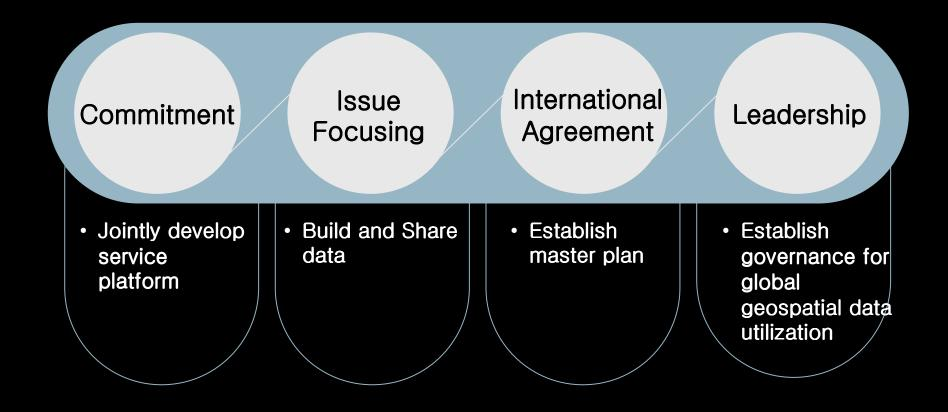
Issue Focusing

International Agreement

Leadership

- Select issues that need to get solved and concentrate on them
- International agreement
- Local system improvement
- Standard

- Lead Cooperation
- Adjust Opinions



Role for global cooperation

UN



- Establish UN-centered governance for global geospatial information
- Take the lead in establishing a master plan of global geospatial information use
- Invest in geospatial information projects for developing countries, jointly with ODA

Government 📶

- Push for active sharing of public geospatial data
- Encourage compliance with the global standards (ISO, OGC) in the field of geospatial information

Enterprise 📈

- Jointly develop a platform for global geospatial information service (Joint Product)
- Support developing countries in geospatial information development project
- · Build a cooperative and collaborative working framework among companies